An Historical Geography of NYS Settlement Sequence II:

Post Revolution Period 1780-1865

© AFG 2012

## Settlement Sequence 1780-1865: Post-Revolution Period

Revolutionary War ends in 1781.

- After the war the Iroquois (who were allies of the British) were evicted from their land.
- This opened large areas to white settlement and leads to the rapid settling of all habitable areas of NYS.

How was this land distributed?

2

#### Settlement Sequence 1780-1865 Post-Revolution Period

NYS government takes control of all Indian land (newly created State of New York needs money)

- -The state keeps some land (military tracts) to give to members of the militia.
- -The state sells most of the land to developers.
- -Land developers divide the land and sell parcels to individuals.

Excellent farmland draws people from other states and from Europe.

3

# By 1810 over 60,000 people moved into western NYS. And Purchases, 1786-1793 NOTE: Until 1791 Vermont was part of the original New York colory. And the original New York colory.

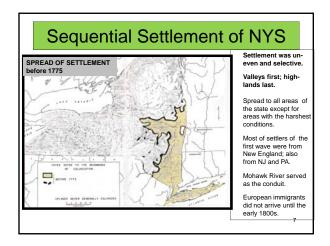
#### 1780-1865 Post-Revolution Period

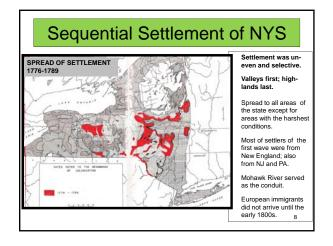
- The basic population distribution pattern is imprinted on the state map.
- Focal points (towns) are created and they are linked by a crude road network.
- With the influx of farmers to virgin arable land,
   New York becomes a major agricultural state producing grains and other essential foodstuffs:

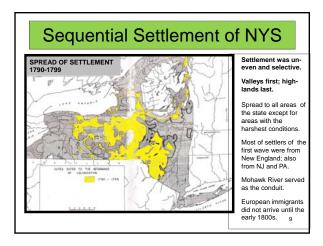
"The nation's breadbasket"

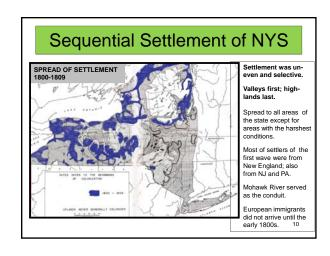
-

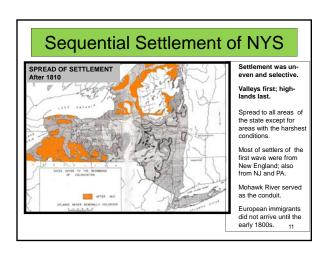
#### Sequential Settlement of NYS SPREAD OF SETTLEMEN uneven and selective. Valleys first; highlands last. Spread to all areas of the state except for areas with the harshest conditions. Most of settlers of the first wave were from New England also from NJ and PA. Mohawk River served 1776 - 1785 Conside Never European immigrants did not arrive until the early 1800s. 6

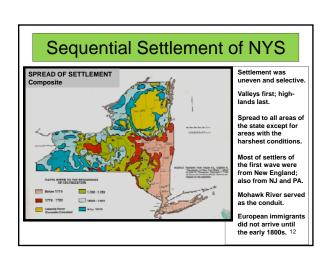












#### What was the lure?

- Overcrowded conditions and a harsh environment in New England were <u>push</u> factors.
- NYS <u>pull</u> factors were:
  - good soil, good climate and level land
  - known resources of lumber, waterpower and minerals, especially salt.
  - headwaters of the Delaware, Susquehanna and Allegheny rivers provided alternate routes to the interior
  - for the curious, there was Niagara Falls.

13

#### War of 1812

NYS was the focus of hostilities between British Canada and the United States during the War of 1812.

#### Battle sites included:

the Niagara Frontier,
 shore of Lake Ontario,
 the Lake Champlain region.



14

### Settlement Sequence 1780-1865 Post-Revolution Period

- After the War of 1812, there was a need to get to food to market as quickly and securely as possible. (There was still a fear of the British.)
- New farmland provided bountiful harvests.
- Overland travel was slow and expensive.

15

## 1818 Land Routes in NYS N.Y.C.-ALBANY PITTSBURGH ROUTES 1818 STEMAN TO THE STATE OF THE STATE